Radiometric Evaluation in a Uranium Mine under a Decommisioning Processs

Vinícius Verna Magalhães Ferreira¹, Carlos Alberto de Carvalho Filho¹, Paulo César Horta Rodrigues¹, Peter Marshall Fleming¹ & Luiz Cláudio Meira-Belo¹

¹ CDTN - Development Center of Nuclear Technology, Belo Horizonte, Brazil

Correspondence: Vinícius Verna Magalhães Ferreira, CDTN - Development Center of Nuclear Technology, Av. Antônio Carlos 6627, Campus UFMG. CEP 31270901, Belo Horizonte, Minas Gerais, Brazil. Tel: 55-31-3069-3127. E-mail: vvmf@cdtn.br

Received: January 13, 2012	Accepted: January 29, 2012	Online Published: April 26, 2012
doi:10.5539/eer.v2n1p13	URL: http://dx.doi.org/1	0.5539/eer.v2n1p13

The research is financed by INCT - National Institute of Science and Technology (Brazil).

Abstract

Mining activities generate several impacts. Besides the environmental damages, the exploration of radioactive minerals, such as uranium and thorium, is responsible for another kind of problems and concerns. Radioactive materials can remain dangerous for long time periods, what requires radioprotection measures in order to protect the health of the workers and the public in general. This work shows the results of a radiometric survey done in a uranium mine that is under a decommissioning process, in the southeast region of Brazil. The results show that there is potassium and radium in almost the whole region called Waste Rock Pile number 4, where tons of wastes are deposited. However, the radiation values are under the permissible limits for workers, although the place can not be considered as a free area, according to the Brazilian rules.

Keywords: radiation, measurements, uranium mining, decommissioning

1. Introduction

The first Brazilian industrial facility associated to the uranium mining activities is located in the municipality of Caldas, Minas Gerais State, and belongs to INB – Nuclear Industries of Brazil. The operation of this complex, named uranium mine Osamu Utsumi, has started in 1982. Nowadays the mining activities are ceased and the site is under the process of decommissioning. Its closure has to fulfill the legal demands of CNEN (National Commission of Nuclear Energy) and IBAMA (Brazilian Institute of the Environment and Renewable Natural Resources). The characterization of the environmental liabilities and the propositions of specific solutions for the contaminated areas due to the uranium mining activities, including acid drainage, are considered the most urgent studies to be carried out in Caldas (Nóbrega, 2007).

Mining activities generate several impacts all over the world, and the establishment of a plan to recover the degraded areas involves several researches. In order to help the development of these studies in the region of Caldas, the CDTN – Development Center of Nuclear Technology, under the scope of the INCT works (National Institute of Science and Technology) proposed to do some researches to characterize the environmental liabilities that exist in the Caldas INB unit. The project was named "Characterization and monitoring of the quality of the water and environment, and recovery of the degraded areas due to the mineral industry, including the recovery of metals from waste and industrial effluents".

This project is coordinated by the Department of Metallurgical Engineering of UFMG – Federal University of Minas Gerais, being partners the UFV – Federal University of Viçosa, the ICB/UFMG – Biological Sciences Institute of UFMG, CEFET/MG – Federal Center of Technological Education (Minas Gerais State), IIEGA – International Institute of Ecology and Environmental Management, and the CDTN.

1.1 Previous Studies

The Plateau of Poços de Caldas was the subject of numerous studies resulting in a considerable amount of bibliographic information. The pioneer study on the geology of the Poços de Caldas Plateau was published by

the Geological Society of London (Derby, 1887), where the first reference to the volcanic plateau can be find. From the 1930's decade, a series of works in the area began, in order to achieve a better understanding of the geology, the distribution of the mineral resources present in the Plateau, and also their economic potential. From the 50's, great emphasis was given to prospective studies of nuclear material in the area. These studies were heavily incremented after the creation of the CNEN in 1962, whose performance in the region aiming the prospection for radioactive minerals contributed to a better knowledge of the geology of the alkaline massif. As result of these studies, radioactive anomalies were found in the "Morro do Ferro" (Iron Hill) and in the "Mina do Cercado" (Fence Mine), among others. Since then, these two places have been extensively studied. The "Morro do Ferro" was the subject of a detailed study coordinated by IAEA - International Atomic Energy Agency, due to its peculiar characteristics. The "Mina do Cercado" was transformed into the first uranium mine operated in Brazil. The task was managed by the former NUCLEBRAS (currently INB).

Since 1976, when the works began in order to characterize the place in details, to execute the mining project and to start the mining operations and the processing of uranium in the "Mina do Cercado", several complementary studies have been carried out in the region. These studies were done to characterize the hydrodynamics of the existent aquifer, to evaluate the flow direction, to verify the status of some bio indicators and to assess the natural radionuclides in the environment, among many others (Amaral, 1979; Paschoa et al., 1979; Vasconcellos et al., 1987; Prado, 1994; Campos et al., 2010).

After the closing of the "Mina do Cercado" in 1995, and the beginning of the studies to recover the degraded areas in this region, several researches have been conducted with the support of the INB. Part of these studies was done through Ph.D. thesis and M.Sc. dissertations, which evaluated several environmental components involved in the hydrogeological and hydrogeochemical characterization of the region. As example, the study of subsurface drainage of the environmental liabilities associated to the disposal of the mining waste from the "Mina do Cercado" evaluated the hydrodynamic properties of the local aquifer by drilling wells and specific tests (MDGEO, 2000). The recharge was evaluated and as a conclusion, the proposal for a groundwater flow model for the region outside the WPR4 - Waste Pile Rock number 4, was obtained and calibrated. Another important study, in the surroundings of Poços de Caldas municipality, aimed to evaluate the groundwater in their hydrogeological and hydrogeochemical aspects, with emphasis on the sources of hydrothermal waters from that city (CETEC, 1987).

The radionuclide transport at Poços de Caldas Plateau was also an object of researches (Barcellos et al., 1990; Fernandes et al., 1995), and it was showed that the tailing pond and the waste pile rock draining acid were the main sources of contamination. More recently, numerical models for simulating water flow and relevant geochemical processes in the site (Franklin, 2007) and alternatives to mitigate the impacts caused by the WPR4 (Nóbrega, 2007) were investigated in the area. Also, previous studies made a hydrogeochemical investigation of the Antas River, in order to verify the contamination in water courses downstream the mine, and the natural attenuation was considered responsible for mitigate the contamination from effluent releases in the area (Lamego et al., 2009).

2. Objective

The objective of this work is to show the results of a radiometric evaluation performed in the study area, measuring the gamma activity, the dose rate values and identifying the existent radionuclides, in order to verify the state of these parameters in the region, as part of the environmental researches that are being carried out. This is the first time that this kind of research is undertaken in the area, evaluating the radiation level in a sampling grid that covers all the WPR4, since the PRAD - Plan to Recover the Degraded Area, was elaborated for the site.

The study area where the radiometric survey was done is the region where the WPR4 is located, that belongs to the INB Caldas. The volume of the WPR4 is 12.4 million cubic meters, which comprehend an area of 569 thousand of square meters, situated in the ancient part of the Consulta stream (Cipriani, 2002). There are 8 Waste Pile Rocks in UTM Caldas facility, but the number 4 is the biggest one, and for this reason it was chosen to be studied. The obtained results were compared to the values of the natural radiation in the region.

3. Study Area Characteristics

The UTM Caldas - Ore Treatment Unit, is located in the southern region of Minas Gerais State (Figure 1), and it is approximately 180 km distant from the city of São Paulo, 350 km from Belo Horizonte and 360 km from the city of Rio de Janeiro (Araújo, 2005).

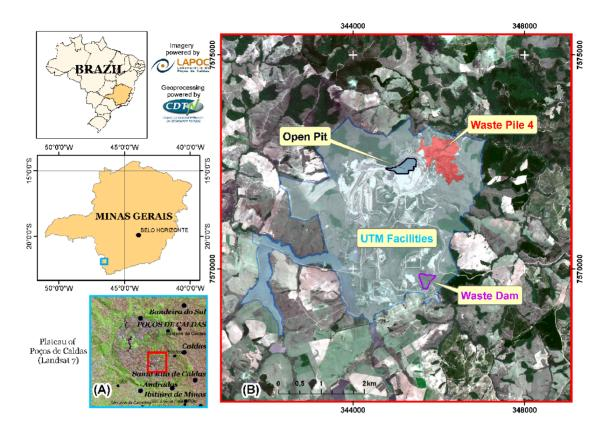


Figure 1. Location of the Caldas municipality and of the UTM

Nowadays, under the scope of the project supported by INCT, several researches are being executed in the WPR4 in order to characterize it as best as possible. Some questions related to the mine pit are under study (Figure 2), as well other important environmental aspects in the site. The main goals are to verify the level of contamination in the waters and sediments in the surrounding regions of the site, and to develop a mathematical model that can describe the hydro balance in WPR4 area (Figure 3) as well. Other studies are evaluating several questions related to the acid mine drainage and the recovery of uranium (Gomes et al., 2011; Santos & Ladeira, 2011; Ladeira & Gonçalves, 2008). It is expected that soon new hydrogeological studies will begin, since a new project that has technical support from the University of Queensland – Australia, was endorsed. This project will have a financial support from FAPEMIG – Research Support Foundation of Minas Gerais State.



Figure 2. Mine pit – Caldas UTM

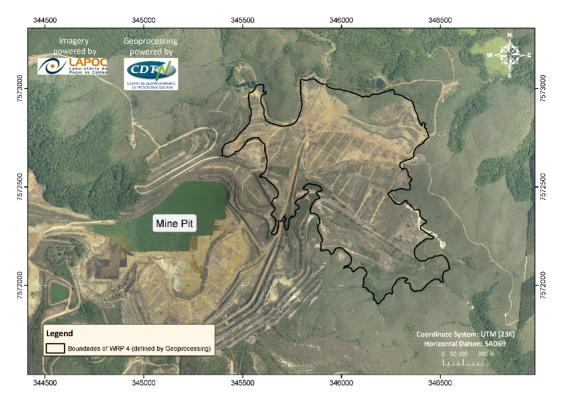
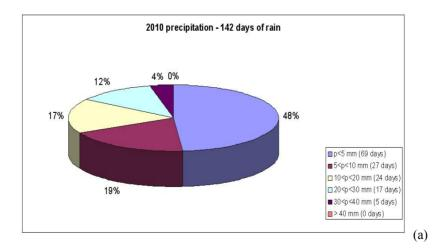
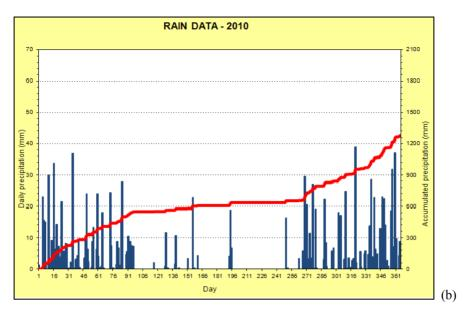


Figure 3. Boundaries of the Waste Rock Pile 4

Also, the behavior of the underground waters in the WPR4 is under study, with the help of probes and piezometers installed in four underground wells. In 2010, with the help of rain gauges, it could be verified the annual precipitation in the WPR4, and rain was registered in 142 days along the year (Figures 4a and 4b). The monitoring of the atmospheric pressure and temperature is underway, besides infiltration tests and the evaluation of the moisture of the soil (Figures 5a and 5b). It is possible to see that the temperature reaches negative values in July 2011.





Figures 4. 2010 pluviometric data in the site under study

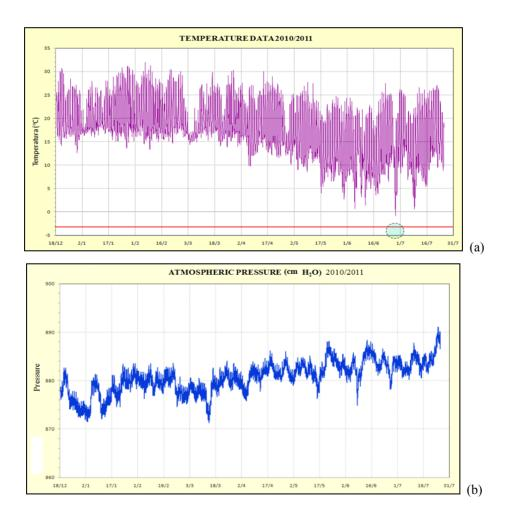


Figure 5. a) Monitoring of the temperature in the study area and b) Monitoring of the atmospheric pressure (both from December 18, 2010 to July 31, 2011)

3.1 Wismut Experience

It is worth emphasizing here that the technicians involved in the decommissioning process have the IAEA support. The project BRA 3013 has as a goal the knowledge exchanges between Brazilian and foreign technicians, aiming the implementation of a decommissioning and remediation plan for the mining and industrial complex located in Caldas. Among other benefits, this project created detailed a technical exchange with the experts from Germany that works in Wismut, including a technical visit to the place, which happened in October 2010.

WISMUT experience in remediation of uranium mining and milling legacies is considered the biggest mining rehabilitation project in the world. From 1945 to 1990, SDAG Wismut in East Germany was the major uranium supplier to the Soviet Union. Estimates indicate that approximately 216,000 tons of uranium were produced. However, during production time neither substantial technical or financial provisions were made for closure of mining and decommissioning process. Immediately following unification of Germany, the WISMUT mining operations were discontinued and a fund of approximately 6.2 billion of Euros was provided for the clean-up and remediation of the environmental liabilities in the uranium mining areas (IAEA, 2005).

After a preliminary survey, the remediation focused on five mining sites (Ronneburg, Aue, Pöhla, Königstein & Gittersee) and two processing sites (Seelingstädt & Crossen). The main tasks to be done were the demolition of contaminated buildings and structures, the cleaning of the area and to solve several questions associated to the waste rock piles, industrial tailings ponds, underground and open pit mines and water treatment (Hagen & Jakubic, 2006), (Czegka et al., 2006). The scope of the closure program was vast and included 5 underground mines, 37 km² of operational areas including 2 milling sites and 311 M m³ of 20,000 tons of uranium deposited in 48 waste rock piles, among other tasks (Hagen, 2007).

4. Methodology

To assess a radiometric evaluation of the study area, a sampling grid was defined for the region. Part of the original net used and installed by the LAPOC – Laboratory of the National Commission of Nuclear Energy in Poços de Caldas, for studies related to the detection of radon gas through passive detectors, was adopted (Macacini, 2008). The grid of the original study was defined in a range of 25 x 25 meters, however due to operational reasons in this activity, the working area was redefined as a 50 x 25 meters grid. Once that the net was defined, in each sampling point the geographical coordinates, the temperature, the gamma radiation rate (CPS - Counts Per Second), the dose rate (μ Sv per hour) and gases samples were obtained/collected. The procedure was made following the recommendations of a technical document of IAEA (IAEA, 2003), which cover all aspects of the uranium mining industry, from exploration to exploitation, decommissioning, and the application of techniques in other non-uranium resources areas.

The measurements were done using a portable gamma spectrometer IdentiFINDER model XYZ, which carries out qualitative and quantitative analysis of gamma radiation using a NaI (Tl) detector and an internal Geiger Mueller (GM) tube. On very high dose rates (above 500 μ Sv/h), the scintillation detector is switched off and the GM tube is responsible for the dose rate display. The initial calibration and, furthermore, the permanent and continuous stabilization running in the background in parallel to any performed measurement, are based on an internal Cs-137 stabilization source. It is valid to observe that in this work, the device had to be turned on outside the research area, due to the existent natural radiation, since the presence of strong sources may disturb the stabilization and calibration of the IdentiFINDER. A precise energy calibration though is essential for the identification of any nuclides found in the field.

After the drilling of the soil in order to collect the gases as part of environmental studies (Abreu et al., 2011), the radiation measurement was done with the device touching the soil surface. The procedure was done in sequence, covering all the sampling points in the study area. The soil temperature was also checked (this parameter was used in the gases analyses). It is valid to emphasize that the device must be pointed to the source of radiation. If the acquisition time is too short or the radiation level is too low, the identification algorithm does not start. The instrument was programmed to detect only one or two radionuclides, in order to optimize its performance. The IdentiFINDER has a trust level in the measurement that goes from zero (what means unlikely) to ten – very likely. A very weak indication is displayed as "-". This trust level represents the capacity of the device to identify correctly the spectrum of the radionuclides.

ISO 18589-1 (ISO, 2005) provides guidance for measurements of radionuclides in the soil, including the studies made for decommissioning purposes. It defines general procedures of gamma spectrometry measurement, and requirements for measurements of radioactivity in the soil. ISO recommends that sampling must be representative of the area under investigation, what was followed since the measurements were done in the

whole WPR4 area using, as indicated, a portable radioactivity detector that can identify individual radionuclides. The limits of the IdentiFINDER go from 0.01 μ Sv/h up to 1 Sv/h, what answer to the ISO needed requirements. It is valid to emphasize here that the CDTN emitted a calibration certificate for the IdentiFINDER (CDTN, 2009), where the error in all measurements was declared as 5% for the range of its operation in WPR4. For bigger values the uncertainties order reaches 8%.

Figure 6 shows the sampling net in the region of study. The field works were performed in June and July of 2010.

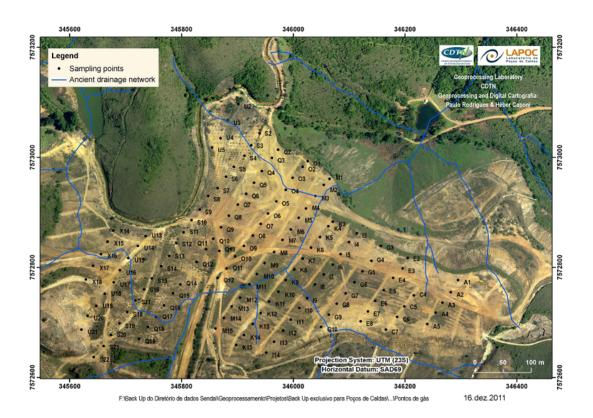


Figure 6. Sampling net used in the study

5. Results and Discussion

Table 1 shows some results of the evaluations done in the study area.

Point Code	Dose Rate µSv/h	CPS	Radio nuclide 1	Trust level	Radio nuclide 2	Trust level	Point Code	Dose Rate µSv/h	CPS	Radio nuclide 1	Trust level
A1	1.35	1540	Ra 226	5	-	-	K15	1.27	1533	Ra 226	6
A2	1.26	1494	Ra 226	5	-	-	KSW	1.48	1693	Ra 226	7
A3	0.94	1162	Ra 226	5	-	-	M15	1.46	1717	Ra 226	6
A4	0.86	1082	Ra 226	5	-	-	M1	1.00	1156	-	-
A5	1.08	1312	Ra 226	6	-	-	M2	1.00	1175	-	-
ASW	1.90	2040	Ra 226	6	K40	4	M3	1.76	1835	Ra 226	6
B0	0.89	1213	Ra 226	5	-	-	M4	1.21	1431	Ra 226	4
B1	1.52	1812	Ra 226	6	-	-	M6	0.95	1281	-	-

Table 1.1	Results	of the	measurements
-----------	---------	--------	--------------

Point Code	Dose Rate µSv/h	CPS	Radio nuclide 1	Trust level	Radio nuclide 2	Trust level	Point Code	Dose Rate µSv/h	CPS	Radio nuclide 1	Trust level
B2	1.38	1725	Ra 226	5	-	-	M7	1.05	1237	Ra 226	4
B3	0.89	1103	Ra 226	5	K40	4	M8	2.26	2462	Ra 226	8
B4	0.89	1195	Ra 226	4	-	-	M9	0.91	1183	Ra 226	4
B5	0.78	1096	Ra 226	5	-	-	M10	0.89	1142	-	-
C4	1.32	1581	Ra 226	5	-	-	M12	0.80	1079	-	-
C5	0.88	1141	Ra 226	5	-	-	M13	0.90	1160	-	-
C6	1.04	1305	Ra 226	4	-	-	M14	0.93	1200	-	-
C7	1.60	1810	Ra 226	6	-		01	1.00	1170	Ra 226	4
CSW	1.70	1845	Ra 226	5	K40	4	02	0.62	834	-	-
D2	1.14	1390	Ra 226	4	-	-	O3	1.15	1390	-	-
D3	0.96	1270	Ra 226	4	-	-	O4	1.80	1970	Ra 226	6
D4	1.48	1680	Ra 226	7	-	-	05	1.56	1703	Ra 226	6
D5	0.70	930	Ra 226	4	-	-	O6	1.24	1433	Ra 226	4
E2	0.55	756	-	-	-	-	07	1.42	1620	Ra 226	4
E3	0.83	1030	-	-	-	-	08	1.27	1477	-	-
E4	1.71	1865	Ra 226	5	-	-	09	1.32	1504	Ra 226	5
E5	0.91	1153	-	-	-	-	O10	0.43	718	-	-
E6	0.90	1114	Ra 226	1	-	_	011	1.21	1440	-	_
E7	1.75	1943	Ra 226	7	-	_	012	0.97	1203	-	_
E8	1.43	1661	Ra 226	4	-	_	Q2	2.12	2280	Ra 226	6
ESW	1.95	2179	Ra 226	7	-	_	Q3	2.72	2990	Ra 226	7
F3	1.37	1520	Ra 226	6	_	_	Q4	1.48	1670	Ra 226	5
F4	1.61	1800	Ra 226	7	_	_	Q5	1.53	1727	Ra 226	5
F5	0.86	1160	Ra 226	6	_	_	Q6	1.10	1266	Ra 226	4
G3	0.53	762	-	-	_	_	Q8	1.13	1320	Ra 226	5
G4	0.83	1032	_	_	_	_	Q9	1.30	1544	Ra 226	5
G5	0.91	1121	Ra 226	4	_	_	Q10	2.21	2458		7
G6	0.75	1000	Ra 226	5	_	_	Q11	1.28	1560	Ra 226	5
G7	0.91	1105	-	-	_	_	Q12	1.23	1458	-	-
G8	0.97	1188	_	_	_	_	Q12 Q14	1.02	1220	Ra 226	5
G9	1.12	1300	_	_	_	_	Q14 Q15	0.78	995	-	-
G10	1.12	1373	Ra 226	6	_	-	Q16	0.79	1014	_	_
GSW	1.33	1462	Ra 226	4	K40	1	Q10 Q17	1.00	1260	_	_
X14	1.35	1618	Ra 226	4	K 40	1	Q17 Q18	1.26	1447	Ra 226	6
X14 X18	1.30	1652	Ra 226	4 6	K 40 K 40	1	Q18 Q19	1.20	1447	Ra 226	6
ISW	1.41	1417	Ra 226	4	K 40 K 40	1	S3	2.03	2278	Ra 226	4
H4	0.87	1205	Ra 226	4 5	12 40	-	53 S4	2.03	2278	Ra 226	4 7
п4 I3	0.87	852	Ra 226 Ra 226	5	-	-	84 85	2.23 1.54	1777	Ra 226 Ra 226	7 7
15 I4	0.88	832 1086	- Ka 220	5	-	-	85 86	1.05	1263	Ra 226 Ra 226	6
				- 5	-	-	50 S9				5
15 16	0.82	1013	Ra 226		-	-		1.89	2085	Ra 226	
I6 17	0.88	1081	Ra 226	4	-	-	S10	1.51	1695	Ra 226	6
I7	0.74	981	Ra 226	4	-	-	S11	1.33	1545	Ra 226	5

Point Code	Dose Rate µSv/h	CPS	Radio nuclide 1	Trust level	Radio nuclide 2	Trust level	Point Code	Dose Rate µSv/h	CPS	Radio nuclide 1	Trust level
18	0.69	915	Ra 226	1	-	-	S12	1.38	1540	Ra 226	1
19	0.76	1031	-	-	-	-	S13	1.14	1362	Ra 226	1
I10	1.54	1778	Ra 226	5	-	-	S14	0.94	1210	Ra 226	5
I11	1.03	1254	Ra 226	4	Pu240	0	S15	0.74	1017	-	-
I12	1.30	1526	Ra 226	5	-	-	S16	0.78	1020	Ra 226	1
I13	1.07	1291	Ra 226	5	-	-	S17	1.16	1420	Ra 226	6
I14	1.05	1282	Ra 226	6	-	-	S18	1.05	1301	-	-
JO	0.80	1103	Ra 226	5	-	-	S19	1.41	1590	Ra 226	6
J1	0.84	1066	Ra 226	5	-	-	S20	1.04	1258	Ra 226	5
J2	0.99	1312	Ra 226	5	-	-	S21	1.49	1638	Ra 226	8
J3	1.22	1566	Ra 226	6	-	-	S22	1.18	1307	Ra 226	5
J4	0.65	920	Ra 226	4	-	-	U2	0.76	971	Ra 226	4
K3	0.82	972	Ra 226	6	-	-	U3	0.72	928	-	-
K4	1.38	1617	Ra 226	7	-	-	U4	1.52	1704	Ra 226	6
K5	1.00	1243	Ra 226	1	-	-	U5	2.32	2533	Ra 226	7
K6	0.94	1150	Ra 226	1	-	-	U13	1.62	1859	Ra 226	5
K7	0.92	1128	Ra 226	4	-	-	U14	1.76	1962	Ra 226	7
K8	1.01	1224	Ra 226	5	-	-	U15	1.62	1860	-	-
K9	0.83	1080	Ra 226	5	-	-	U16	1.36	1633	Ra 226	5
K10	0.91	1114	Ra 226	5	-	-	U17	1.50	1675	Ra 226	6
K11	0.88	1101	-	-	-	-	U18	2.08	2325	Ra 226	7
K12	1.08	1300	-	-	-	-	U19	0.77	950	-	-
K13	1.00	1203	-	-	-	-	U20	0.75	975	-	-
K14	0.87	1102	Ra 226	4	-	-	U21	0.81	1022	-	-
M5	1.30	1441	Ra 226	7	K40	1	X15	1.18	1408	Ra 226	5
M11	0.87	1135	Ra 226	5	Pu240	0	X16	1.28	1538	Ra 226	6
MCA	1.30	1517	Ra 226	6	K40	1	X17	1.24	1560	-	-
Q7	1.28	1472	Ra 226	5	K 40	1	Y0	1.54	1823	Ra 226	5
Q130	1.00	1188	Ra 226	5	Pu240	1	Y1	0.76	987	Ra 226	4
S2	1.73	1920	Ra 226	5	K 40	1	Y2	0.63	912	Ra 226	4
S 7	1.20	1400	Ra 226	5	K 40	1	Y3	1.01	1212	Ra 226	5
S 8	1.09	1275	Ra 226	6	K 40	1	Y4	1.55	1912	Ra 226	5
H1	0.71	964	Ra 226	5	-	-	Z1	0.95	1201	Ra 226	5
H2	1.20	1504	Ra 226	5	-	-	Z2	0.66	912	Ra 226	5
Н3	0.88	1221	Ra 226	0	-	-					

It is possible to see that ²²⁶Ra was found in 77.5% of the points where the values were measured, and in some points the trust level of the device reaches 8. Potassium 40 and ²⁴⁰Pu were found in less than 1% of the points, however the trust level indicates that is not likely the presence of these two nuclides.

A statistical analysis was performed considering all the measurements presented in Table 1, with the help of the MINITAB 16 software. The results show that only four points are considered as outliers: M8, Q3, Q10 and U5 (Figure 7), and all of them are located at the northwestern part of the WPR4. The gamma radiation and the dose rate distribution curves have the same aspect, as expected (Figure 8).

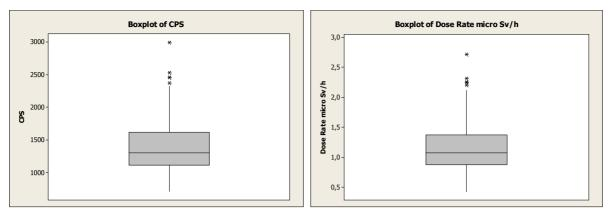


Figure 7. Boxplots of CPS and dose rate

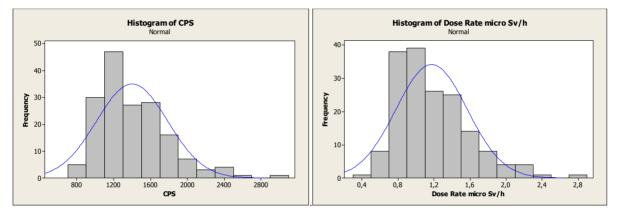
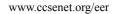


Figure 8. Histogram (normal distribution) for CPS and dose rate

Figures 9 and 10 show the obtained results for gamma activity and dose rates. It is possible to observe the existence of a central zone going from NE to SW where the gamma activity rate (and also the dose rate) is relatively smaller, probably due to the presence, in a significant amount, of a allochthonous clay-like material that was deposited in the surface of the waste pile in order to act as a barrier to prevent the infiltration of rainwater.

Table 2 shows some results of the statistical analysis for the counts per second and for the dose rate.

Parameter	Dose rate (µSv/h)	Counts per second
Mean	1.17	1398.8
SD - Standard Deviation	0.40	386.1
Minimum value	0.43	718.0
1 st quartile	0.88	1117.5
Median	1.08	1301.0
3rd quartil	1.38	1619.0
Maximum value	2.72	2990.0
95% interval confidence for mean	1.11 – 1.23	1340.2 - 1457.4
95% interval confidence for median	1.00 - 1.20	1246.2 - 1419.1
95% interval confidence for SD	0.35 - 0.44	348.9 - 432.3



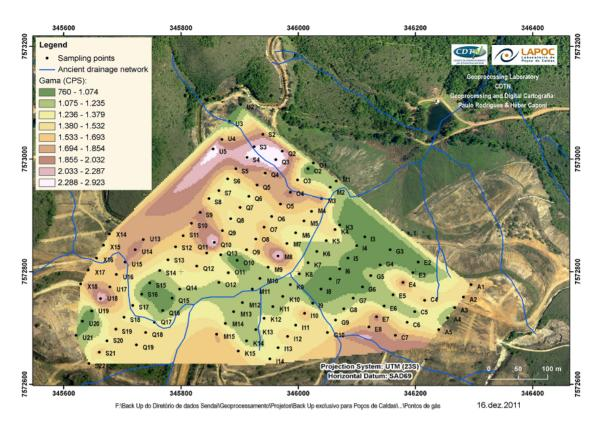


Figure 9. Spatial distribution of the gamma activity rates (CPS)

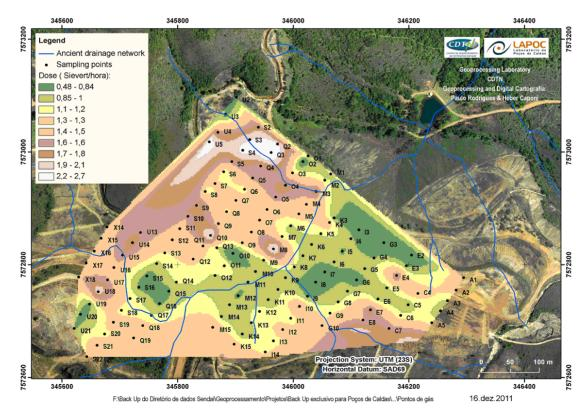


Figure 10. Spatial distribution of the dose rates values

According to CNEN rules (CNEN, 2005), the limit dose established for workers is 20 mSv/year which corresponds to a dose rate of approximately 2.28 μ Sv/h. In this study 169 points were analyzed, and only in two of them the dose rate measured had a higher value than the limit: Q3 (2.72 μ Sv/h) and U5 (2.32 μ Sv/h).

A pre operational environmental survey performed in 1978/1980 in the region of Poços de Caldas plateau measured the natural radiation, and the average value found was 0,22 μ Sv/h (Amaral et al., 1984). Considering this value as the natural background of the plateau, and subtracting it from the measured values, only the point Q3 remains above the limit dose established for workers. Thus, according to this work, the study site, although practically all free for workers, is not a free area for the public, since the limit established for the public in free areas, according to the national rules, is 1 mSv/year (0,14 μ Sv/h). It is worth emphasizing that the values considered were measured at ground level and at the entrance of the holes. This configuration provides information on dose in extremities (feet in this case) and not dose of whole body, although the values used to refer to measures of whole body. So, the obtained values are conservative in favor of the safety of the individual. In addition, the shielding effect due to the layer of soil on the radioactive material was removed, highlighting the effect of the presence of radionuclide in the deeper layers of soil.

UNSCEAR (2000) considers a classification of radioactive areas according to the average effective dose of the natural radiation:

- less than 5 mSv/year = normal values;
- between 5 and 20 mSv/year = medium values;
- between 20 and 50 mSv/year = high values;
- higher than 50 mSv/year = very high values.

Thus, according to this classification, it is possible to see that the values (Table 1), except for Q3 and U5, are considered medium or normal. Nevertheless, in the "Mina do Ferro" area, the values found in previous researches are very high (Table 3), and the radiation levels are above the safety limits. However, this is a rural area with almost none inhabitants.

Municipality	Area/zone	Arithmetical average dosis (mSv/year)	Number of points	Minimum value (mSv/year)	Maximum value (mSv/year)	Average dosis weighted by population (mSv/year)
Andradas	Municipality	0.59	93,645	0.19	8.60	0.54
	Urban area	0.54	21,413	0.19	1.33	0.54
	Rural area	0.61	72,125	0.19	8.60	0.53
Caldas	Municipality	0.70	113,349	0.13	14.43	0.66
	Urban area	0.75	8363	0.30	4.13	0.71
	Rural area	0.69	105,692	0.13	14.43	0.59
Ibitiúra de	Municipality	0.55	14,119	0.23	1.96	0.62
Minas	Urban area	0.70	2810	0.34	1.65	0.69
	Rural area	0.52	11,493	0.23	1.96	0.51
Poços de	Municipality	1.03	109,854	0.15	95.05	0.98
Caldas	Urban area	0.98	62,363	030	3.74	0.98
	Rural area	1.09	49,160	0.15	95.05	0.85
Santa Rita de	Municipality	0.48	78,290	0.09	1.70	0.57
Caldas	Urban area	0.64	5781	0.26	1.26	0.64
	Rural area	0.47	73,041	0.09	1.70	0.47

Table 3. Measurements of the natural radiation in the uranium mine surrounding cities (SES/MG, 2009)

It is valid to observe here that from 2004 to 2009, a survey was done in five municipalities that are close to the region of study: Poços de Caldas, Andradas, Caldas, Ibitiúra de Minas and Santa Rita de Caldas. The objective of this research was to measure the natural radiation that exists in the area, aiming to verify if the levels represented a danger to the population, since this situation can be found in some countries, as Sudan, where a dose of 38.4 mSv/year was measured and in India, where previous studies found 31.4 mSv/year (Hendry, 2009). The survey was performed in an area of 230.187 km², and the measurements were done in 409.257 points. However, the values found showed that the cities under study do not present high values, as expected for a region where the environmental radioactive level is high, and the same conclusion was obtained in other studies (Sachett, 2002).

According to another studies done in Brazil, the natural radiation that exists in the surrounding cities of the uranium mine is not much higher than those ones from other parts of the country. Table 4 shows some results of these measurements (SES-MG, 2009).

Studied area	Number of points	(mSv/year)
São Paulo capital- 43 health districts in the municipality	118	0.75
Rio de Janeiro capital - (preserved lands, part of Recreio dos Bandeirantes neighborhood)	4268	0.65
Águas da Prata – São Paulo State (15 urban areas)	848	0.65
Guarapari – Espirito Santo State (24 urban areas)	9815	0.73
Andradas - Minas Gerais State (10 urban areas)	3546	0.61
Caldas - Minas Gerais State (urban area)	345	0.80
Poços de Caldas - Minas Gerais State (15 urban areas)	7189	0.89
Poços de Caldas - Minas Gerais State (urban area)	7189	0.91

Table 4. Measurements of natural radiation in some brazilian municipalities (SES/MG, 2009)

6. Conclusions

The decommissioning of UTM/INB Caldas is a task that challenges all the professionals involved in the project since this is the first time that this kind of task is done in Brazil. To quantify and evaluate to damages created by the mining activity is not a simple problem, but efforts are being done to assess the contamination in the waters and sediments in the surrounding regions of the INB site.

This work showed the preliminary net that was chosen to analyze the WPR-4 area, and it was possible to verify that there is Ra-226 in the whole area. Also, K-40 was found in several points were the measurements were done. In some places Pu-240 was found, but according to the trust level, this result should be not considered as reliable. The radiation levels found show that the study site can not be considered as a free area.

The environmental liabilities existent in the study area should be carefully evaluated and quantified, since the nuclear area is always seen as a sector that does not show transparency in its actions and procedures. The local community should be informed of all the tasks that are being executed. Public acceptance and participation is a vital key for the success of all the questions related to the nuclear sector.

Acknowledgments

The authors thank the INCT, FAPEMIG and CNPq support, and the other colleagues involved in the project tasks. Also, the INB collaboration was vital for the development of the activities, as well the activities of Dr. Alexandre Oliveira (LAPOC), coordinator of the project BRA 3013.

References

Abreu, C. B., Fleming, P. M., Ciminelli, V. S. T., Rodrigues, P. C. H., Lopez, D. L., & Branco, O. E. A. (2011). Soil gas compositions as a tool for understanding acid mine drainage formation and air flow in a uranium waste rock pile. 11th Congress of the IMWA - International Mine Water Association – Mine Water – Managing the Challenges. (pp. 247-252). Aachen, Germany. ISBN 978-1-897009-47-5.

- Amaral, E. C. S. (1979). Comportamento do Ra 226 no ambiente aquático da região da mina de urânio, Poços de Caldas, MG. Dissertation (*Master's degree in Biological Sciences*) – Biophysics Institute, Federal University of Rio de Janeiro, Brazil.
- Amaral, E. C. S., Azevedo, H. L. P., & Mendonça, A. H. (1985). Pre operational environmental survey at the uranium mine and mill site, Poços de Caldas, Minas Gerais, Brasil. *The Science of the Total Environment*, 42(3), 257-266. http://dx.doi.org/10.1016/0048-9697(85)90061-0
- Araújo, V. P. (2005). Análise crítica do sistema de gerenciamento de rejeitos provenientes de mineração e beneficiamento de urânio – um estudo de caso da unidade de concentrado de urânio/INB. *Dissertation* (*Master's degree in Radioprotection and Dosimetry*), Radioprotection and Dosimetry Institute – National Commission of Nuclear Energy, Rio de Janeiro – RJ, Brazil.
- Barcelos, C. C., Amaral, E., & Rochedo, E. (1990). Radionuclide transport by Poços de Caldas Plateau Rivers, Brazil. *Environmental Technology*, *11*(6). 533-540. http://dx.doi.org/10.1080/09593339009384894
- Campos, M. B., Azevedo, H., Nascimento, M. R. L., Roque, C. V., & Rodgher, S. (2010). Environmental assessment of water from a uranium mine (Caldas, Minas Gerais State, Brazil) in a decommissioning operation. *Environmental Earth Sciences*, 62(4), 857-863. http://dx.doi.org/10.1007/s12665-010-0572-9
- CDTN Development Center of Nuclear Energy. (2009). Certificado de calibração 5544/CDTN/09. Serviço de dosimetria das radiações. Laboratório de calibração de dosímetros. Belo Horizonte Brazil.
- CETEC Technological Center of Minas Gerais. (1987). Avaliação Hidrogeológica e Hidroquímica dos Arredores de Poços de Caldas – Belo Horizonte. Technical Report. 137 pages. Belo Horizonte – Brazil.
- CNEN National Commission of Nuclear Energy. (2005). NN-3.01 Basic Guidelines for Radiological Protection. Rio de Janeiro Brazil. Retrieved from http://www.cnen.gov.br/seguranca/normas/mostra-norma.asp?op=301 (January 28, 2012).
- Cipriani, M. (2002). Mitigação dos impactos sociais e ambientais decorrentes do fechamento definitivo de minas de urânio. Ph.D. Thesis (*Doctor's degree in Geosciences Administration and Mineral Resources Policies*), State University of Campinas, SP Brazil.
- Czegka, W., Hanisch, C., Junge, F., Zerling, L., & Baborowski, M. (2006). Changes in Uranium concentration in the Weisse Elster River as a mirror of the remediation in the former WISMUT mining area. Uranium in the Environment. (1st ed.). Heidelberg, Germany: Springer Link. 875-884. http://dx.doi.org/10.1007/3-540-28367-6 91
- Derby, O. A. (1887). On nepheline rocks in Brazil, with special reference to the association of phonolite and foyaite. Quarterly *Journal of the Geological Society of London*, 43, 457-473. http://dx.doi.org/10.1144/GSL.JGS.1887.043.01-04.35
- Fernandes, H. M., Veiga, L. H. S., Franklin, M. R., Prado, V. C. S., & Taddei, J. F. (1995). Environmental impact assessment of uranium mining and milling facilities: a study case at the Poços de Caldas uranium mining and milling site, Brazil. *Journal of Geochemical Exploration*, 52(1-2), 161-173. http://dx.doi.org/10.1016/0375-6742(94)00043-B
- Franklin, M. R. (2007). Modelagem numérica do escoamento hidrológico e dos processos geoquímicos aplicados à previsão da drenagem ácida em uma pilha de estéril da mina de urânio de Poços de Caldas – MG. Ph. D. *Thesis (Doctor's degree in Sciences: Civil Engineering).* Federal University of Rio de Janeiro, Brazil.
- Gomes, A. F. S., Lopez, D. L., & Ladeira, A. C. Q. (2011). Characterization and assessment of chemical modifications of metal-bearing sludges arising from unsuitable disposal. *Journal of Hazardous Materials*, 199-200, 418-425. http://dx.doi.org/10.1016/j.jhazmat.2011.11.039
- Hagen, M. (2007). The Wismut Uranium Mining Rehabilitation Project Running for 15 Years Lessons Learned and Achievements. *Advanced Materials Research, 20-21*(Biohydrometallurgy: From the Single Cell to the Environment), 243-247. http://dx.doi.org/10.4028/www.scientific.net/AMR.20-21.243
- Hagen, M., & Jakubick, A. (2006). Returning the WISMUT legacy to productive use. Uranium in the Environment. (1st ed.). Heidelberg, Germany: Springer Link. 11-26. http://dx.doi.org/10.1007/3-540-28367-6 2
- Hendry, J. H., Simon, S. L., Wojcik, A., Sohrabi, M., Burkant, W., Cardis, E., ...Hayata, I. (2009). Human exposure to high natural background radiation: what can it teach us about radiation risks? *Journal of Radiological Protection*, 29(2A), 29-42. http://dx.doi.org/10.1088/0952-4746/29/2A/S03

- IAEA International Atomic Energy Agency. TECDOC-1363. (2003). Guidelines for radioelement mapping using gamma ray spectrometry data. Vienna, Austria. Retrieved from http://www-pub.iaea.org/mtcd/publications/pdf/te_1363_web.pdf (January 29, 2012).
- IAEA International Atomic Energy Agency. TECDOC-1463. (2005). Recent developments in uranium exploration, production and environmental issues. Proceedings of a technical meeting organized by the IAEA in cooperation with the OECD Nuclear Energy Agency and DIAMO State Owned Enterprise held in Straz, Czech Republic, 6-8 September. Retrieved from http://www-pub.iaea.org/MTCD/Publications/PDF/te_1463_web.pdf (January 28, 2012).

IdentiFINDER User's manual. (2005). Target Systemelectronic gmbh. Germany.

- ISO International Organization for Standardization. (2005). 18589-1 Measurement of radioactivity in the environment-soil. Part 1: general guidelines and definitions. Switzerland.
- Ladeira, A. C. Q., & Gonçalves, C. R. (2008). Uranium recovery and manganese removal from acid mine drainage. WIT (Wessex Institute of Technology) Transactions on Ecology and the Environment, 111, WP080451. http://dx.doi.org/10.2495/WP080451
- Lamego, F., Lauria, D., Vasconcellos, L., Clain, A. F., Scassioti Filho, W., Antunes, I., & Nascimento, M. (2009). Hydrogeochemistry of Antas River, Poços de Caldas (MG, Brazil). XII Brazilian Congress of Geochemistry. Ouro Preto – MG, Brazil.
- Macacini, J. F. (2008). Desenvolvimento de método para quantificação de taxa de exalação de 222Rn em bacia de rejeitos radioativos e estudo de solo como material mitigador. *Ph. D. Thesis (Doctor's degree in Sciences)*Center of Nuclear Energy in Agriculture, São Paulo University, SP Brazil.
- MDGEO Hydrogeological Services Ltda. (2000). Inventário dos pontos de água no entorno da Mina Osamu Utsumi e demais instalações das Indústrias Nucleares do Brasil S/A. Technical Report, 78 pages.
- Nóbrega, F. A. (2007). Análise de Múltiplas Variáveis no Fechamento de Minas Estudo de Caso da Pilha de Estéril BF-4, Mina Osamu Itsumi, INB Caldas, Minas Gerais. *Dissertation (Master's degree in Mineral Engineering)*, Federal University of Ouro Preto, MG Brazil.
- Paschoa, A. S., Baptista, G. B., & Montenegro, E. C. (1979). Ra-226 concentrations in the hydrographic basins near uranium mining and milling in Brazil. Low-level radioactive waste management. *Health physics* society twelfth midyear topical symposium (pp. 337-350). Williamsburg, Virginia, USA.
- Prado, V. C. S. (1994). O impacto da produção de concentrado de urânio sobre a qualidade da água dos rios -Um estudo de caso na área do Complexo Mínero Industrial do Planalto de Poços de Caldas. *Dissertation* (*Master's Degree in Sciences, Nuclear Engineering and Energy Planning*). Federal University of Rio de Janeiro – Brazil.
- Sachett, I. A. (2002). Caracterização da radiação gama ambiental em áreas urbanas utilizando uma unidade móvel de rastreamento. *Ph.D. thesis (Doctor's degree in Biology)* Rio de Janeiro State University, Rio de Janeiro Brazil.
- Santos, E. A., & Ladeira, A. C. Q. (2011). Recovery of Uranium from Mine Waste by Leaching with Carbonate-Based Reagents. *Environmental Science & Technology*, 45, 3591-3597. http://pubs.acs.org/doi/abs/10.1021/es2002056
- SES-MG Health State Secretary of Minas Gerais State. (2009). Project Poços de Caldas Plateau: Research cancer and natural radiation. Technical Report. 112 pages. Belo Horizonte Brazil. Retrieved from http://www.cnen.gov.br/lapoc/Projeto_pocos_de_caldas.pdf (January 31, 2012).
- UNSCEAR United Nations Scientific Committee on the Effects of Atomic Radiation (2000). Sources and effects of ionizing radiation. United Nations Scientific Committee on the effects of atomic radiation. Report to the General Assembly. Vol. I. Sources. Annex B Exposures from natural radiation sources.
- Vasconcellos, L. M. H., Amaral, E. C. S., & Vianna, M. E. (1987). Uptake of ²²⁶Ra and ²¹⁰Pb by food crops cultivation in a region of high natural radioactivity in Brazil. *Journal of Environmental Radioactivity*, *5*(4), 287-302. http://dx.doi.org/10.1016/0265-931X(87)90004-X